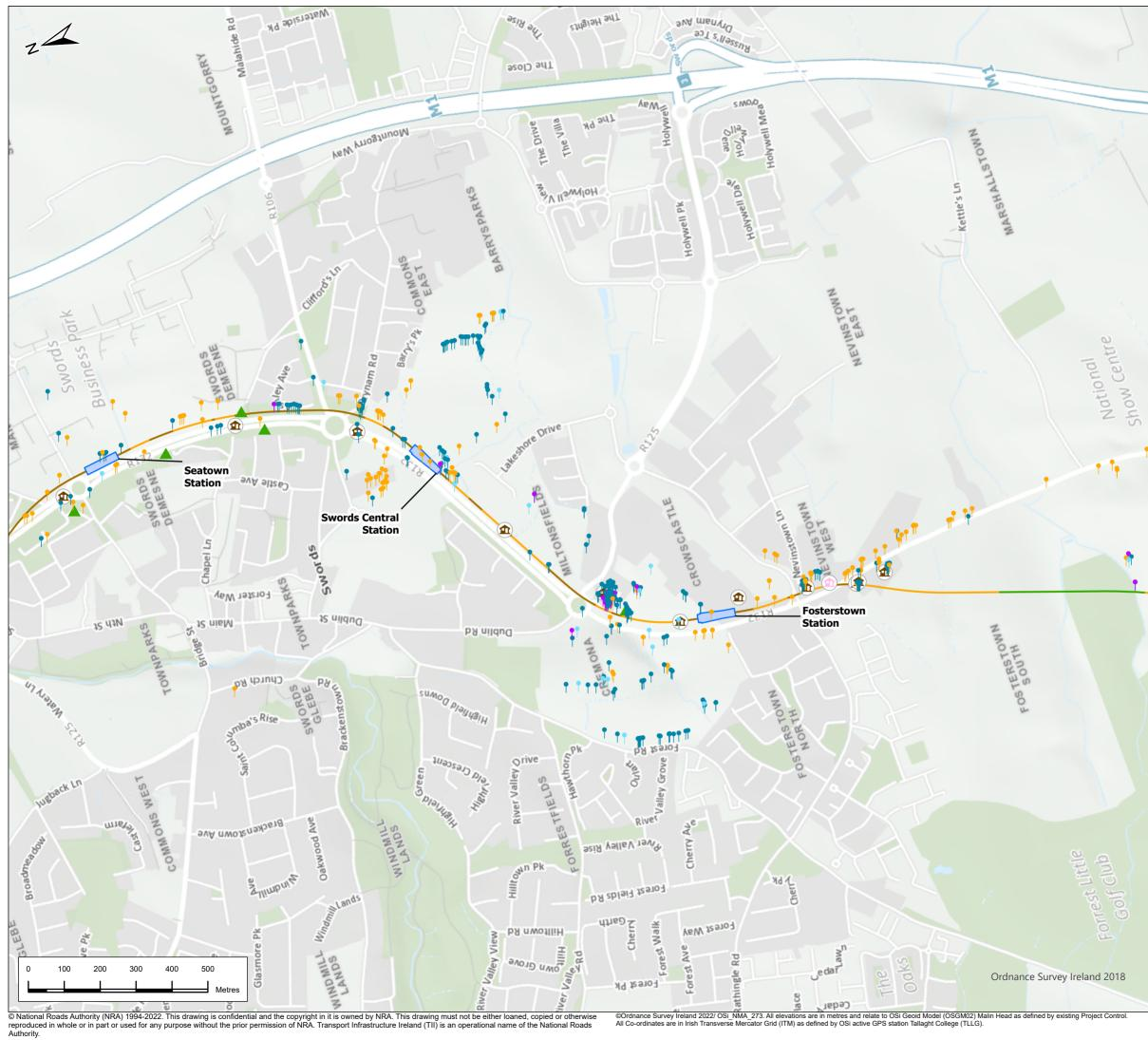
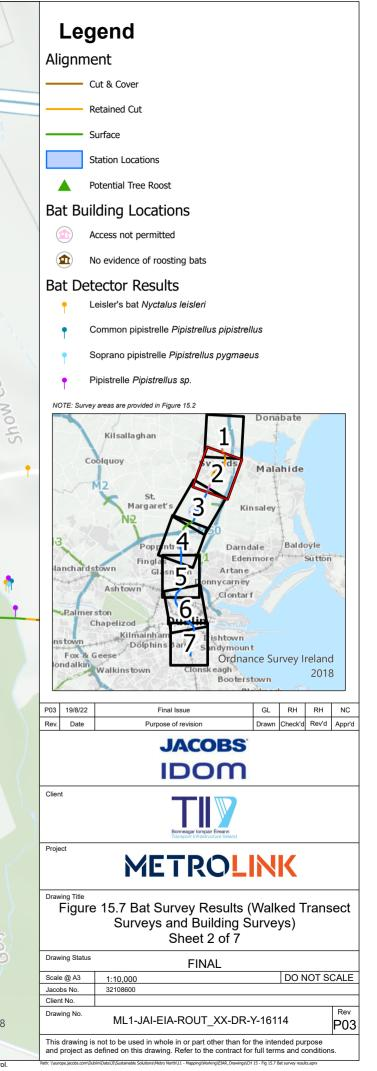


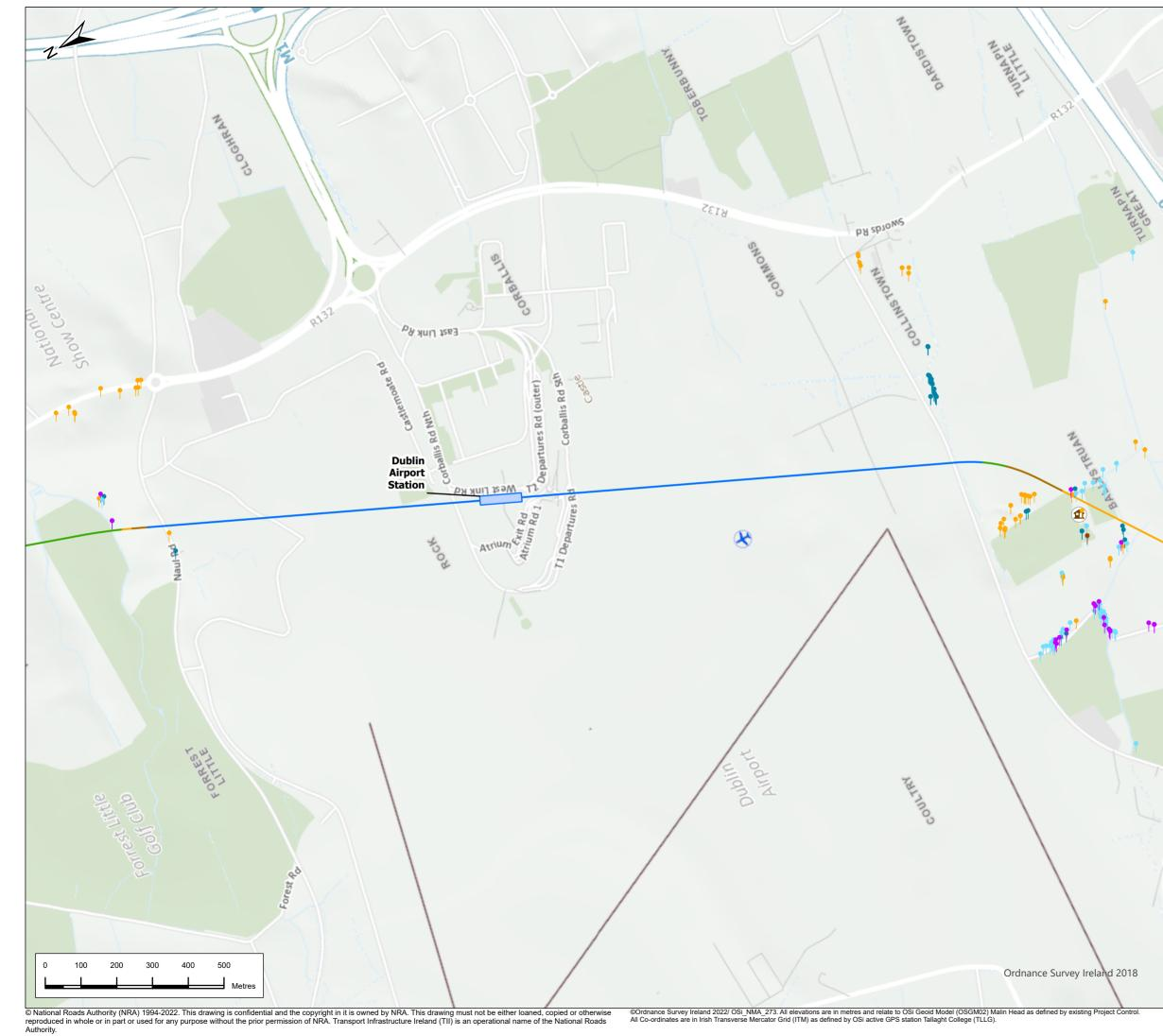
© National Roads Authority (NRA) 1994-2022. This drawing is confidential and the copyright in it is owned by NRA. This drawing must not be either loaned, copied or otherwise reproduced in whole or in part or used for any purpose without the prior permission of NRA. Transport Infrastructure Ireland (TII) is an operational name of the National Roads Authority.

©Ordnance Survey Ireland 2022/ OSi\_NMA\_273. All elevations are in metres and relate to OSi Geoid Model (OSGM02) Mi All Co-ordinates are in Irish Transverse Mercator Grid (ITM) as defined by OSi active GPS station Tallaght College (TLLG).

		and					
⊢	Leg	end					
SEATOWN EAST	Alignment						
Ш Z	Cut &	Cover					
M	Retain	ned Cut					
ATC	Surfa	ce					
SEA	Viadu	ct					
	Statio	n Locations					
	_	tial Tree Roost					
	Bat Buildir	ng Locations					
	Acces	is not permitted					
-	No ev	vidence of roosting bats					
		tor Results					
	1	enton's bat <i>Myotis daubentonii</i>					
	Myoti	s bat species Myotis sp.					
	- Leisle	er's bat <i>Nyctalus leisleri</i>					
X	Comr	non pipistrelle Pipistrellus pipistrellus					
Pa	Sopra	ano pipistrelle Pipistrellus pygmaeus					
ss	Pipist	relle Pipistrellus sp.					
vo	Brow	n long-eared bat Plecotus auritus					
Sir	NOTE: Survey	r areas are provided in Figure 15.2					
Bu	-	Don	abate				
		Kilsallaghan 1	$\mathbf{N}$				
	Co	olquoy					
	5		ahide				
1		st 12	F T				
	$\langle \cdot \rangle$	N2 Kinsaley	1-4				
$\sim$	13	A	1//				
	X	Poppint Darndale	Baldoyle	1-1-1			
	lanchards	town Glasn n Artane					
	Ashtown Glontarf						
	Palmer						
$\sim$	ALL DE LE	Kilmainham 7 I ishtown					
	Fox & C	Dolphins Barr Sundymount					
KS	londalkin	Walkinstown Clonsk eagh	urvey Ireland 2018				
AR		Booterstown					
OWNPARKS	P03 19/8/22	Final Issue GL	RH RH	NC			
NO.	Rev. Date	Purpose of revision Drawn	h Check'd Rev'd	Appr'd			
F		JACOBS					
		IDOM					
	Client						
7		Bonneagar lompair Éireann Transport Infrastructure Ireland					
	Project	METROLIN					
		METRULIN					
N∀ UMO1	Drawing Title						
T	Figure 15.7 Bat Survey Results (Walked Transect Surveys and Building Surveys) Sheet 1 of 7						
1 F							
Ave							
41	Scale @ A3	FINAL 1:10,000	DO NOT SO	CALE			
1	Jacobs No.	32108600					
lasmore P <sub>k</sub>	Client No. Drawing No.		11.2	Rev			
nor.		ML1-JAI-EIA-ROUT_XX-DR-Y-16 <sup>4</sup>		P03			
lasr	This drawing is not to be used in whole in or part other than for the intended purpose and project as defined on this drawing. Refer to the contract for full terms and conditions.			s.			

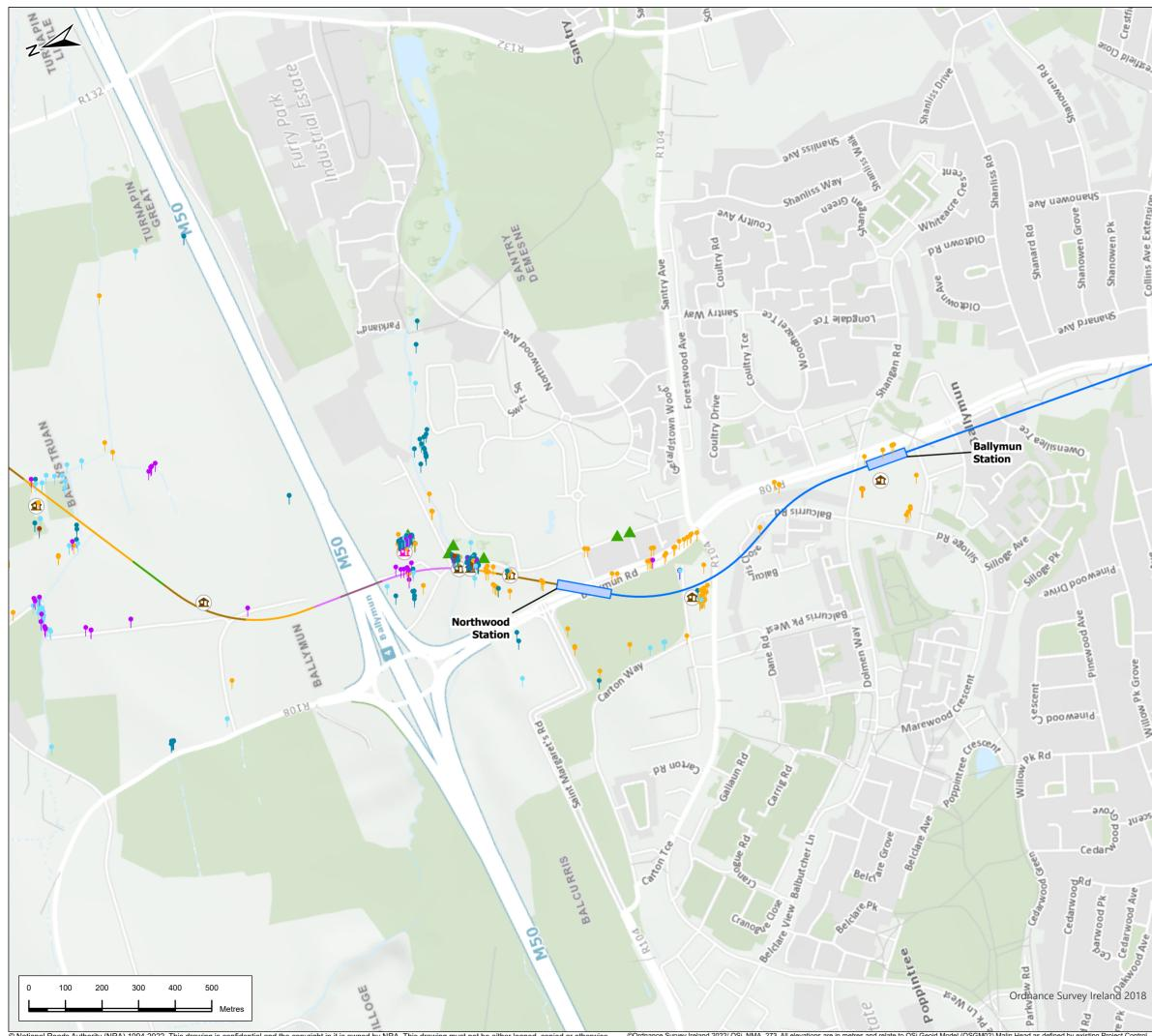






©Ordnance Survey Ireland 2022/OSI\_NMA\_273. All elevations are in metres and relate to OSi Geoid Model (OSGM02) Malir All Co-ordinates are in Irish Transverse Mercator Grid (ITM) as defined by OSi active GPS station Tallaght College (TLLG).

	Le	egend						
	Alignn	•						
/		Cut & Cover						
		<ul> <li>Retained Cut</li> </ul>						
		= Surface						
		- Tunnel						
		Station Locations						
0		Potential Tree Roost						
2	Bat Bu	uilding Locations						
		No evidence of roosting bats						
	Bat De	etector Results						
	•	Myotis bat species Myotis sp.						
	<b>†</b>	Leisler's bat Nyctalus leisleri						
	•	Common pipistrelle Pipistrellus pipistrellus						
	Ť	Soprano pipistrelle Pipistrellus pygmaeus						
	Pipistrelle Pipistrellus sp.							
	NOTE: Si	Survey areas are provided in Figure 15.2						
	~		abate					
		Kilsallaghan	22/					
	$\Sigma $	Coolquoy V Mala	ahide					
~	X	M2 st 2						
$\backslash$		Margaret's 3 Kinsaley	1					
	X	Poppint Darndale Fingla 11 Edenmore	Baldoyle					
	lanchardstown Glasn En Artane							
	Ashtown							
	Pain	Chapelizod						
	nstowr	Milmainham Dolphins Bar Sundymount						
	Fox	& Geese Ordnance Su	,					
	P	Booterstown	2018					
	P03 19/8/2	/22 Final Issue GL	RH RH NC					
	Rev. Date		Check'd Rev'd Appr'd					
		JACOBS						
		IDOM						
	Client							
7								
		Bonneagar lompair Éireann Transport Infrastructure Ireland						
2	Project							
		METROLIN	K					
·	Drawing Title Figure 15.7 Bat Survey Results (Walked Transect Surveys and Building Surveys) Sheet 3 of 7							
-/								
1								
1	Drawing Sta	FINAL						
	Scale @ A3 Jacobs No.		DO NOT SCALE					
•	Client No.		Bar					
	Drawing No.	ML1-JAI-EIA-ROUT_XX-DR-Y-161	<sup>15</sup> P03					
		ing is not to be used in whole in or part other than for the inte						

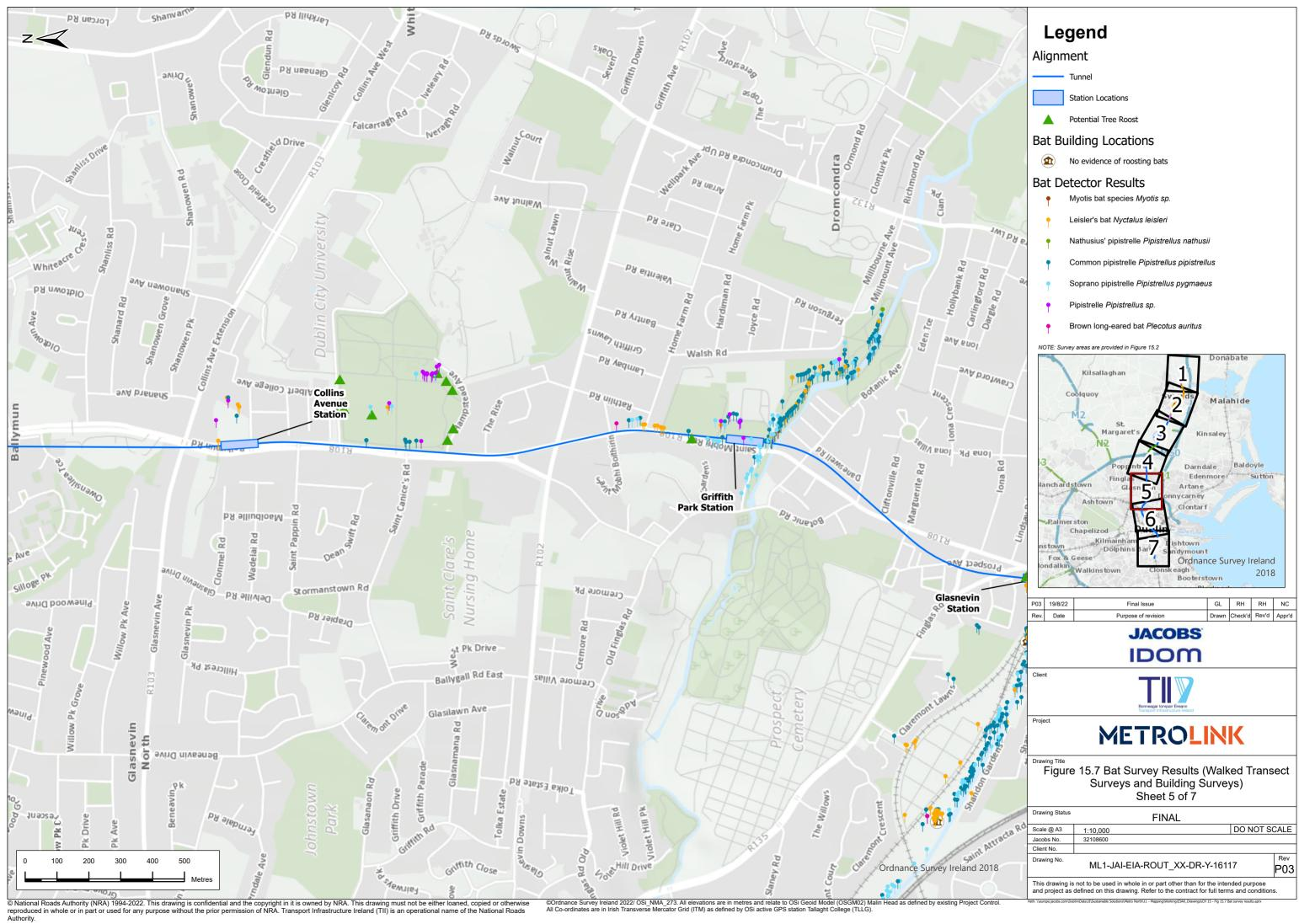


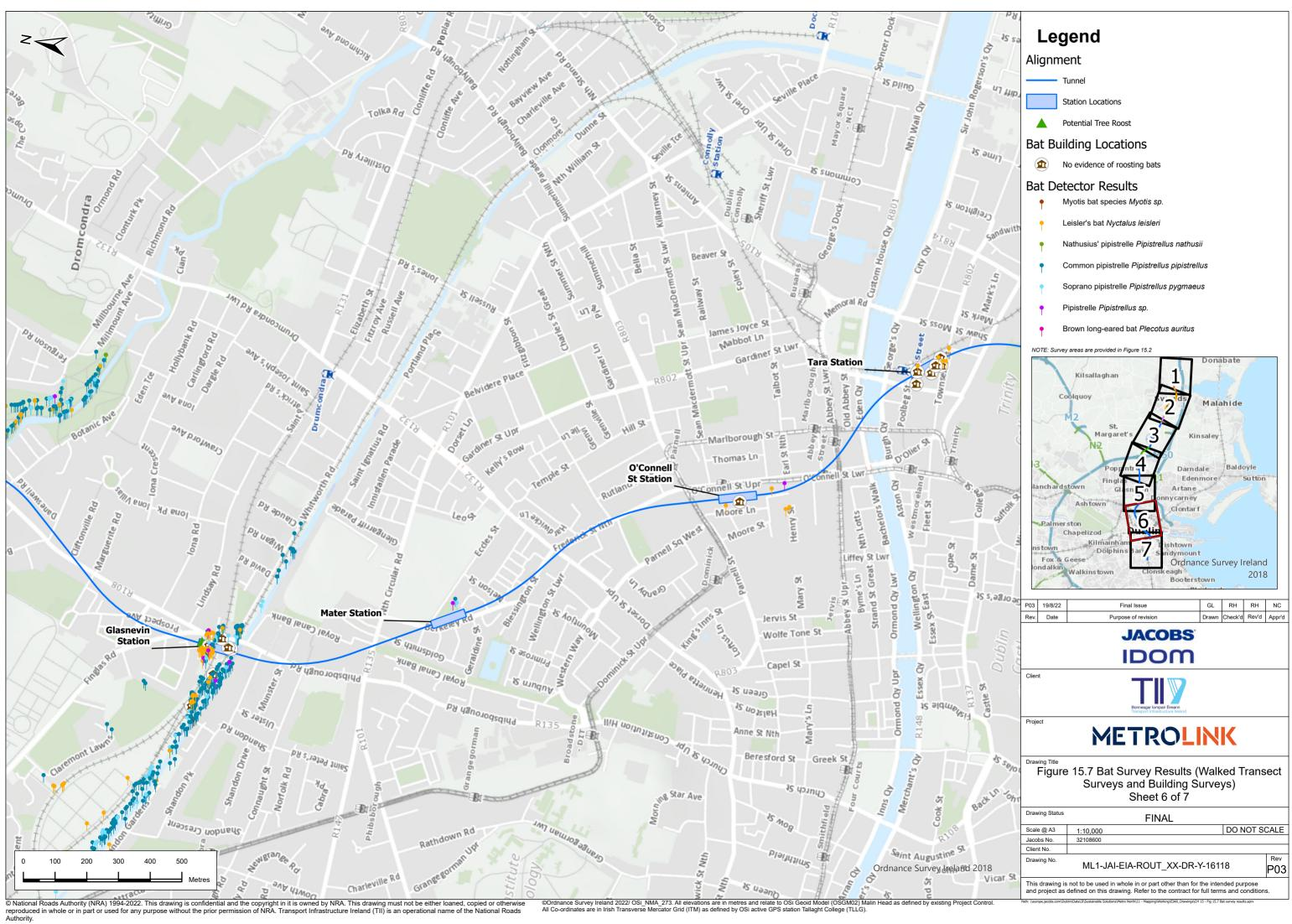
© National Roads Authority (NRA) 1994-2022. This drawing is confidential and the copyright in it is owned by NRA. This drawing must not be either loaned, copied or otherwise reproduced in whole or in part or used for any purpose without the prior permission of NRA. Transport Infrastructure Ireland (TII) is an operational name of the National Roads Authority.

©Ordnance Survey Ireland 2022/ OSi\_NMA\_273. All elevations are in metres and relate to OSi Geoid Model (OSGM02) M All Co-ordinates are in Irish Transverse Mercator Grid (ITM) as defined by OSi active GPS station Tallaght College (TLLG).

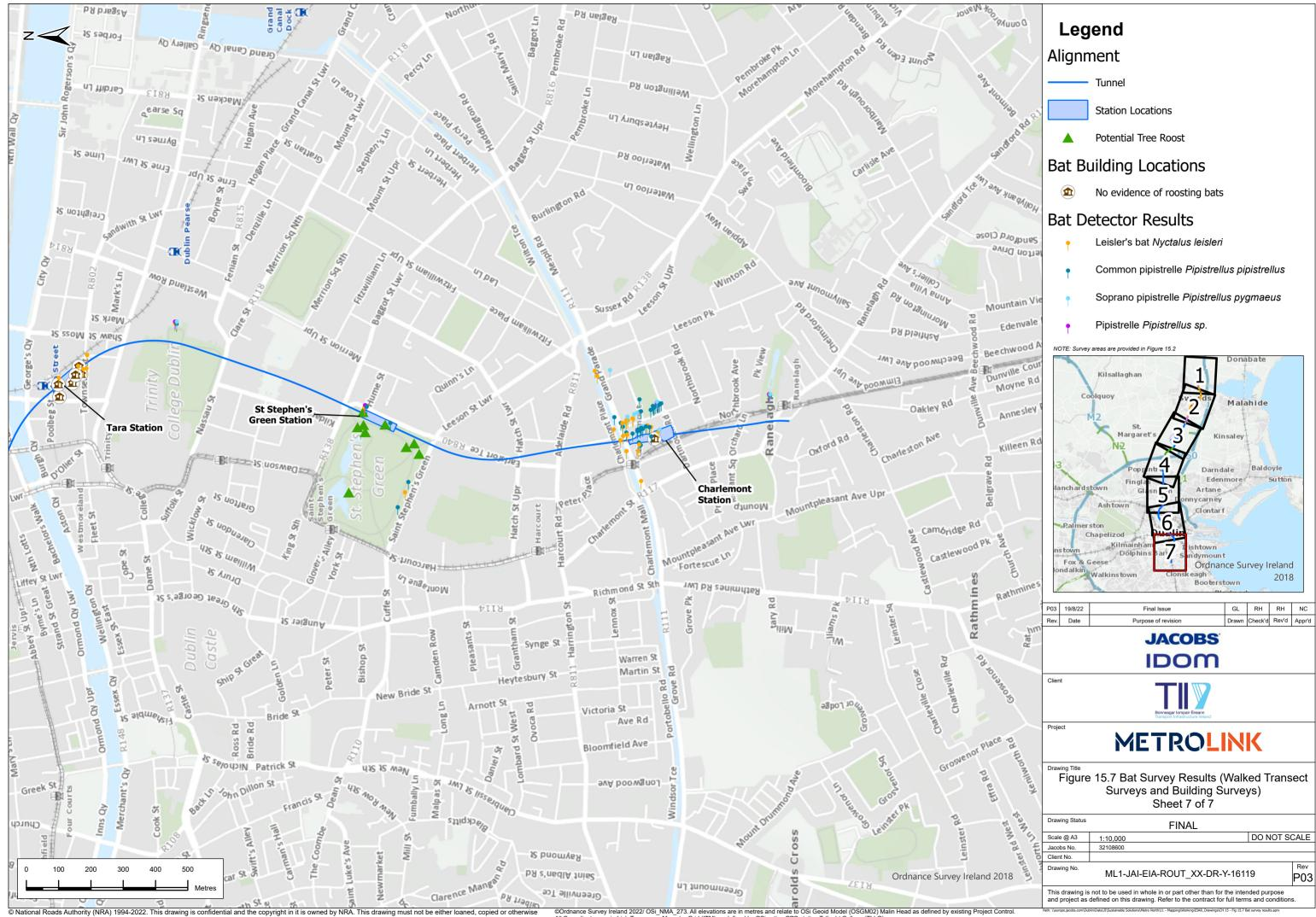
		lond					
	Lec	jend					
Crea	Alignment						
		& Cover					
	Incli						
		ined Cut					
	Surfa						
	Tunr						
	Viad						
uo		on Locations					
Collins Ave Extension	Potential Tree Roost Bat Building Locations						
Ext		vidence of roosting bats					
Ave		ano pipistrelle roost					
llins	$\bigcirc$	tor Results					
CO		tis bat species <i>Myotis sp.</i>					
	e Leisl	ler's bat Nyctalus leisleri					
	Com	amon pipistrelle Pipistrellus pipistrellus					
PHI		rano pipistrelle Pipistrellus pygmaeus					
	1	strelle <i>Pipistrellus</i> sp.					
	I						
	NOTE: Survey areas are provided in Figure 15.2 Donabate						
	Kilsallaghan						
	G	oolquoy	21				
	25	Mala	ahide				
$ \rightarrow $	M2 st						
	Margaret's 3 Kinsaley						
	1		1//				
	×	Poppint T Darndale	Baldoyle Sutton				
ave	lanchard	stown Glasn n Artane					
Willow PK	51	Ashtown Clontarf					
low	Palmer		4				
Ŵ		Chapelizod Kilmainham 7 Tishtown					
	Fox &	Dolphins Barr Sindymount	un ov Iroland				
	londalkin	Walkinstown Clonsk eagh	2018				
	1	Booterstown					
	P03 19/8/22	Final Issue GL	RH RH NC				
	Rev. Date	Purpose of revision Drawn	Check'd Rev'd Appr'd				
III.N		JACOBS					
		IDOM					
	Client						
		Bonneagar Iompair Éireann					
S S S S S S S S S S S S S S S S S S S	Project	Transport infrastructure Ireland					
d and		METROLIN	Κ				
2 Illian							
	Drawing Litle	e 15.7 Bat Survey Results (Wall	ked Transect				
1		Surveys and Building Surve					
		Sheet 4 of 7					
e	Drawing Status	FINAL					
14	Scale @ A3	1:10,000	DO NOT SCALE				
	Jacobs No. Client No.	32108600					
8	Drawing No.	ML1-JAI-EIA-ROUT_XX-DR-Y-161	16 Rev P03				
		s not to be used in whole in or part other than for the inte	nded purpose				
		defined on this drawing. Refer to the contract for full terr					

rol.





All Co-ordinates are in Irish Transverse Mercator Grid (ITM) as defined by OSi active GPS station Tallaght College (TLLG).



© National Roads Authority (NRA) 1994-2022. This drawing is confidential and the copyright in it is owned by NRA. This drawing must not be either loaned, copied or otherwise reproduced in whole or in part or used for any purpose without the prior permission of NRA. Transport Infrastructure Ireland (TII) is an operational name of the National Roads Authority.

All Co-ordinates are in Irish Transverse Mercator Grid (ITM) as defined by OSi active GPS station Tallaght College (TLLG).